

# รายงานวิจัยฉบับสมบูรณ์

# การกำหนดเส้นทางขนส่งอาหารและถุงยังชีพฉุกเฉินขณะเกิดภัยพิบัติทางธรรมชาติที่ลำเลียง โดยอากาศยานไร้คนขับ (UAV) หรือโดรน (Drone)

หัวหน้าโครงการวิจัย

ดร.พชร กิจจาเจริญชัย

คณะโลจิสติกส์ มหาวิทยาลัยบุรพา

โครงการวิจัยนี้โครงการวิจัยประเภทงบประมาณรายได้ งานวิจัยพัฒนาและถ่ายทอด เทคโนโลยี จากกองทุนเพื่อการวิจัย เงินอุดหนุนทุนการวิจัย คณะโลจิสติกส์

ประจำปี 2563

# รายงานวิจัยฉบับสมบูรณ์

การกำหนดเส้นทางขนส่งอาหารและถุงยังชีพฉุกเฉินขณะเกิดภัย พิบัติทางธรรมชาติที่ลำเลียงโดยอากาศยานไร้คนขับ (UAV) หรือ โดรน (Drone)

> ดร.พชร กิจจาเจริญชัย คณะโลจิสติกส์

> > กุมภาพันธ์ 2566

### กิตติกรรมประกาศ

This research is fully funded by Faculty of Logistics, Burapha University using department's internal research fund based on Technology & Research Development Program 2020 (referred to a.09/2563)

งานวิจัยฉบับนี้สำเร็จได้ด้วยดี เนื่องจากได้รับการสนับสนุนงบประมาณจากคณะโลจิสติกส์มหาวิทยาลัย บูรพา โดยงานวิจัยฉบับนี้เป็นโครงการวิจัยประเภทงบประมาณเงินรายได้ งานวิจัยพัฒนาและถ่ายทอดเทคโนโลยี จากกองทุนเพื่อการวิจัย เงินอุดหนุนทุนการวิจัย คณะโลจิสติกส์ มหาวิทยาลัยบูรพา ประจำปี พ.ศ. 2563 เลขที่ สัญญา ล.09/2563

> พชร กิจจาเจริญชัย กุมภาพันธ์ 2566

## บทคัดย่อ (Abstract)

The combined use of trucks and drones in last-mile delivery offers a more efficient and faster way to make deliveries from an operational standpoint. In this paper, we propose a new routing model that combines different vehicle fleets, including hybrid trucks, traditional trucks, and large drones, to deliver packages from a depot to different destinations cooperatively. This research will give us a better understanding of this drone logistics application, particularly in routing optimization. It can be further implemented to mitigate the impacts of natural disasters, mainly earthquakes, flooding, and landslides. This research aims to study the possibility of using drones to deliver relief supplies such as food, water, and medicine for humanitarian purposes during natural disaster periods to find the best possible route to directly reach the destination and minimize the flying time in the air. We develop a Mixed Integer Programming (MIP) formulation to solve the I-VRPD optimally on a simulated small-scale problem and conduct a case study in one of the most affected regions by natural disasters. The numerical analysis demonstrates an improvement in the delivery time using three experiments that include testing the model on a set of benchmark problems and a case study based on the actual scenario. The results show that the delivery time of the proposed model with the integration of three types of vehicle fleets can outperform the operation performed by a single-vehicle fleet by a significant percentage.

# สารบัญ

	หน้า
กิตติกรรมประกาศ	4
บทคัดย่อ	5
สารบัญตาราง	7
สารบัญภาพ	8
บทที่ 1 บทนำ	9
1.1 Introduction	9
1.2 Objective	10
1.3 Benefit	10
1.4 Scope of study	10
บทที่ 2 แนวคิดทฤษฎีและผลงานวิจัยที่เกี่ยวข้อง	11
2.1 Background	12
2.2 Related work	15
บทที่ 3 รายละเอียดเกี่ยวกับวิธีดำเนินการวิจัย	18
3.1 Problem Definition	18
3.2 Notation	19
3.3 The key part of the model	21
3.4 Mathematical Formulation	22
บทที่ 4 ผลการวิเคราะห์ข้อมูล	28
4.1 Case Study	28
4.2 Experiment with VRP Benchmark	30
4.3 Comparison of I-VRPD MIP and other MIP routing models	31
บทที่ 5 สรุปผลและข้อเสนอแนะ	26
5.1 Summary	34
5.2 Suggestion	34
บทที่ 6 ผลผลิต	35
บรรณานุกรม	36
รายงานทางการเงิน	41
ประวัตินักวิจัย	42

# สารบัญตาราง

	หน้า
Table 4.1 Comparison of the results between MIP I-VRPD, MIP VRPD and MIP CVRP	32
on small-size instance	

# สารบัญภาพ

	หน้า
Figure 2.1 Examples of a hybrid truck with a small drone and a large/cargo drone	14
for delivery purposes	
Figure 2.2 Illustration of the Integrated Vehicle Routing Problem with Drones (I-VRPD)	15
Figure 3.1 Figure 3.1: Supplies Delivery Problem as part of the Response Phase in the	18
Disaster Management Cycle diagram	
Figure 4.1 Result of the case study	29
Figure 4.2 Result of testing the model with the benchmark using different combination	s 30
of vehicles	
Figure 4.3 Average delivery time reduction among various settings	31

## Chapter 1

### Introduction

#### 1.1 Introduction

In the last half-century, Thailand has been impacted by natural disasters that have killed and injured countless thousands and economically destroyed residential property and infrastructure. Typical natural disasters occurred in Thailand include floods, droughts, tropical storms, tsunamis, forest fires, landslides, earthquakes, and hailstorms, etc. Many organizations, both private and public, collaborate in mitigating such threat, monitoring disaster situation, responding and managing the situation, and providing assistance and relief in the immediate aftermath of a disaster. In this modern age, various technologies can help reduce the impact of natural disasters by presenting the opportunity to expedite and magnify the impact of humanitarian relief efforts through greater efficiency and responsiveness; reaching more people, sooner, more cost-effectively, and saving more lives.

Unmanned aerial vehicle (UAV) or drones are one of the most promising and powerful new technologies to improve disaster response and relief operations. Drones naturally complement traditional manned relief operations by helping to ensure that operations can be conducted safer, faster, and more efficiently. In the past, drones are used to provide emergency support team by providing the precise locations of the victims and monitoring the situation closely which enhances the team's ability to evaluate the situation with the proper response. However, not many studies have been done in the domain of the natural disaster logistic and humanitarian delivery using drones. Drones have advantages of speed and flexibility which allow them to access unreachable areas caused by destruction of the disasters. Thus, it will be ideally beneficial to use them for delivering food and relief supplies during emergency situation.

This research aims to study the possibility of using drones to deliver relief supplies for the humanitarian purpose during natural disaster period with the goal to find out the best possible route to directly reach the destination as well as to minimize the flying time in the air. We believe that this research will give us a better understanding of this drone logistic application particularly

in the area of routing optimization and can be further implemented in the real situation as the natural disaster occurs.

#### 1.2 Objective

- 1.) To study the application of drones in the aspect of supporting the relief operation team during the natural disaster period.
- 2.) To compare the performance in term of speed and delivery time of traditional delivery and the proposed delivery using drones given the same circumstance.
- 3.) To formulate and develop a mathematical model as well as a solution method to solve the routing problem.
- 4.) To generate the case study of using drones to deliver relief supplies using the proposed model from the real data.
- 5.) To conduct sensitivity analysis on different sets of parameters to obtain the optimal solutions on various settings.

#### 1.3 Benefits

We believe that this research can benefit different stakeholders who are mainly involved with and manage the relief operation. First of all, our proposed model will show the potential benefits of using drones to make a delivery during a natural disaster event in which the food and relief are extremely important for the survivors. Unlike the other modes of transportation that mainly relies on the typical infrastructure to access the area e.g. road, rail, river,... etc., drones can fly across all types of terrains and can access different regions that are directly affected by the disasters. Secondly, our proposed routing model will demonstrate the best/optimal way for drones to reach the destinations which can significantly reduce the amount of traveling time and efficiently utilize the resources as well as minimize the operating cost. Lastly, with the right parameter tuning, we can apply this model with different case studies to reflect the performance

of our approach in a more realistic situation. Additionally, this work can be further studied for the actual implementation in the real situation.

#### 1.4 Scope of study

Although drones were initially developed for defense operations (e.g., bombing, combat, surveillance, spying), they have a wide range of applications in numerous civilian and environmental fields, including transportation, infrastructure, disaster management, air quality monitoring, agriculture, media, healthcare, and others. In this study, our study primarily focus on the application of drones in logistics for disaster from the operational perspective enables drones to accomplish unique and specific missions for emergency and disaster response and for loss prevention and mitigation. Our model includes, but not limited to, the use of mathematical model, proof of concept and numerical experiments based on different techniques from operation research and computer science field. Please note that we do not cover the hardware and software capabilities and configurations of drones since they are not in our scope of interest.

## Chapter 2

## Background and Related Work

#### 2.1 Background

In the last half-century, the world has been impacted by natural disasters that have killed and injured countless thousands and economically destroyed residential property and infrastructure. Typical natural disasters in different countries include floods, droughts, tropical storms, tsunamis, forest fires, landslides, earthquakes, hailstorms, etc. Many private and public organizations collaborate in mitigating such threats, monitoring disaster situations, responding and managing the situation, and providing assistance and relief in the immediate aftermath of a disaster. In this modern age, various technologies can help reduce the impact of natural disasters by presenting the opportunity to expedite and magnify the impact of humanitarian relief efforts through greater efficiency and responsiveness, reaching more people sooner, more cost-effectively, and saving more lives.

Traditionally, the supply delivery during the natural disaster period was made by ground networks, massive regional distribution facilities, and fleets of vehicles which are only suitable for long-distance, intercity shipping [1]. The traditional truck is not well suited to delivery in areas where the road is damaged from natural disasters like flooding, earthquakes, landslides, etc. Because of this, transportation providers are developing a better solution to last-mile delivery by disrupting their long-standing traditional model and replacing it with a faster, more versatile, and more cost-efficient delivery system. In times of a pandemic, the last mile is also faced with an ever-increasing parcel ship volume that needs fast, cost-effective and ecologically friendly deliveries. The most prominent approach vividly discussed by practitioners and the academic literature to meet these requests is the delivery by autonomous drones, which either depart from a central depot or are launched from a delivery truck. Over the past few years, there has been a

recent discussion about using drones, robots,..., and autonomous vehicles to deliver products to the customer's doorstep in last-mile delivery [2]. Among various types of futuristic vehicles, drones have been recently tested in both academic research and practical aspect to perform such delivery in a specific region permitted by the regulator. Following the announcement of Amazon Prime Air in 2013, many well-known e-commerce companies and traditional logistics curriers like USPS, UPS and FedEx have been testing drone delivery services to deliver various items, including relief supplies, food, and commercial products [3, 4].

Drones have several advantages, including their speed, flexibility, and accessibility to areas where no other modes of transportation can reach. In addition, drones can carry supply kits such as food, water, and medicine during a natural disaster. A small delivery drone can weigh between 0.5 to 3 lbs (250 to 1,300 grams) and deliver items writing between 5 and 30 kilograms (11 to 66 lbs). On the contrary, a delivery truck/trailer usually weighs around 6 tons and has a payload capacity of around 15 tons to 35 tons. Therefore, when pairing a drone with a truck that can carry huge loads and travel long-range, this combination can offset the drone's disadvantages, such as its small capacity and short battery duration. The recent research focuses on synchronizing small drones with trucks to improve last-mile delivery performance. One of the very first models to include this function was introduced by Murray and Chu [5] as the "Flying Sidekick Traveling Salesman Problem" (FSTSP) in which a drone initially travels together with a truck, then departs from a truck to make a delivery and returns to a truck for a battery service. Simultaneously, a truck can travel to the following location without waiting for a drone.

In this paper, we propose a new routing model which includes the synchronization feature between multiple trucks and multiple drones and the capacities of both vehicles that were not previously presented in the FSTSP. We refer to this specific type of truck with the drone equipped on top as a "hybrid truck." In addition to that, we include two more types of vehicle fleets in the routing operation, including a "large drone" or "cargo drone" and a "traditional truck." A large drone is a new "plane-sized" autonomous delivery vehicle that can weigh roughly over 200 lbs and can

carry heavy weight items up to hundreds of pounds. They can fly over long distances for hundreds of miles [6]. Large drones offer speed benefits similar to small drones with more endurance and capacity [7]. However, it comes with a high cost and has been recently tested in only a specific region.

Furthermore, unlike a small drone designed to carry a single item one at a time, a large drone can carry many basic disaster supply kits such as food, water, and medicine. It can stop at multiple locations to deliver the kits before returning to the depot. Lastly, a traditional truck is simply a truck without a small drone and is used in the current delivery. Figures 2.1(a) and 1(b) illustrate the hybrid truck with a small drone and the large drone we discussed.

To the best of our knowledge, previous studies have yet to integrate and combine different types of vehicle fleets involving drones/large drones. Therefore, we intend to study and investigate the benefits of this approach in comparison with the other existing drone routing models used for last-mile delivery. We name this model "Integrated Vehicle Routing Problem with Drones" (I-VRPD). Figure 2.2 demonstrates a simple I-VRPD feasible solution in which three different types of vehicles are used in the setting. As illustrated, the solution routes consist of one hybrid truck with two drones, one traditional truck, and one large drone. The solid grey line represents the solution for the traditional truck, and the dashed line represents the solution for a large drone.





Figure 2.1:Examples of a hybrid truck with a small drone and a large/cargo drone for delivery purposes. (a) A hybrid truck by Workhorse. (b) A large/cargo drone by Elroy

The I-VRPD solution contains the mix of different routes which can be categorized into three types: a hybrid truck route, a traditional truck route and a large drone route. The objective of the proposed model is to find a combination of solution routes from different fleets of vehicles that gives the minimum total delivery time while satisfying all demands from diaster victim. We believe that the successful integration of drones combining with other vehicle types could result in cost efficiency and reduce the delivery time performed by the operators. In this study, we formulate a new mathematical model to solve the Integrated Vehicle Routing Problem with Drones (I-VRPD).

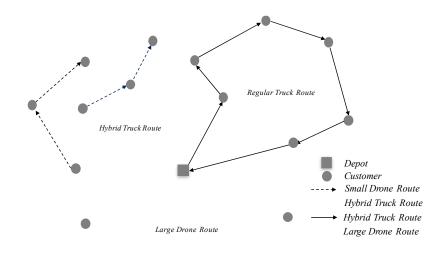


Figure 2.2:Illustration of the Integrated Vehicle Routing Problem with Drones (I-VRPD)

#### 2.2 Related work

The academic routing community has acknowledged the potential application of drones in industrial and commercial operations. There has been an increase in related work in drone routing optimization problems over the past few years literature which includes different classifications such as the objectives optimized, solution methods, applications, constraints, and the practical use in the industry perspective. Several recent survey articles on drone routing for last-mile delivery provide insights into general and emerging modeling approaches and outline trends and future research directions [8, 9, 10]. Most of the papers focus on the vehicle-drone integration routing for delivery which incorporates the use of truck and drone as a combined working unit. The Integrated Vehicle Routing Problem with Drones (I-VRPD) can be considered a variant of the classical Vehicle Routing Problem (VRP) with the implementation of small drones and large drones combined with other fleet types of vehicles. The Vehicle Routing Problem (VRP) is a well-known combinatorial optimization problem in the operation research field to minimize the travel cost of vehicles [11, 12, 13, 14]. We provide relevant papers on our work in this drone routing optimization area.

Initially, FSTSP by Murray and Chu [5] highlighted the idea of synchronizing between a single truck and a single drone. The authors proposed a mathematical formulation and provided a simple heuristic to solve the solutions. Ponza [15] examined the FSTSP in detail and proposed a metaheuristic based on the simulated annealing technique to find reasonable solutions. Ha et

al. [16] modified the FSTSP objective to minimize the total cost of transportation and applied TSP-LS and a Greedy Randomized Adaptive Search Procedure (GRASP) to search for reasonable solutions. Jeong et al. [17] studied how the payload affected drone battery consumption and considered the operation in a prohibited area. In a recent study, Murray and Raj [18] introduced the "Multiple Flying Sidekicks Traveling Salesman Problem" (mFSTSP) by considering heterogeneous drones deployed from the truck or the depot. Kitjacharoenchai et al. [19] proposed the "Multiple Traveling Salesman Problem with Drones" (mTSPD), which has the same feature as FSTSP but considers multiple trucks and drones as well as allows drones to land at any available truck.

Agatz et al. [20] proposed a similar problem to FSTSP called the "Traveling Salesman Problem with Drone" (TSP-D), which can be solved by the MIP model, the heuristics based on local search and dynamic programming. Bouman et al. [21] solved the TSP-D exactly using dynamic programming, while Yurek and Ozmutlu [22] solved the same problem with an iterative optimization algorithm. The TSP-D was further extended by Marinelli et al. [23] so that drones can be launched or land at any location in the network. Other drone routing problems based on TSP include the "Heterogeneous Delivery Problem" (HDP) by Mathew et al. [24], the "Traveling Salesman Problem with multiple Drones" (TSP-mD) by Tu et al. [25], the "TSP with a drone station" (TSP-DS) by Kim and Moon [26] and the "Truck-drone in Tandem Delivery Network" by Ferrandez et al. [27].

As for the drone routing problem extended from the VRP, we found many papers on the "Vehicle Routing Problem with Drones" (VRPD) in which the worst-case analyses and the upper bounds on the cost of deployment were developed [28, 29]. At the same time, others examined the VRPD by implementing "Continuous Approximation" (CA) models to determine the optimal sets of parameters, such as the number of vehicles, the total cost of operation, and the minimum completion time [30, 31]. Hong et al. [32] developed a heuristic to determine the optimal network of recharging locations of drones. Schermer et al. [33] also solved the VRPD with the MILP and the heuristic based on the "Variable Neighborhood Search" (VNS). Similarly, Dorling et al. [34] proposed the "Vehicle Routing Problems for Drone Delivery" with two objective functions: delivery costs and delivery time. Ham [35] additionally extended the dropping and pickup operations for drones in the "Parallel Drone Scheduling Traveling Salesman Problem" (PDSTSP) introduced by

Murray and Chu [5]. Other drone routing problems based on VRP include "Same-Day Delivery Routing Problems with Heterogeneous Fleets" (SDDPHF) by Ulmer and Thomas [36]. "Multi-Trip Drone Routing Problem" (MTDRP) by Cheng et al. [37]. Vehicle Routing Problem with Drones and Time Windows" (VRPDTW) by Pugliese and Guerriero [38] and "Vehicle Routing Problem with Drone Resupply" (VRPDR) by Dayarian et al. [39].

Considering problems in which drones are allowed to carry many packages and stop at multiple locations per launch, we found the following papers, including the "Two-Echelon cooperated Routing Problem for the Ground Vehicle (GV) and its carried unmanned aerial vehicle (UAV)" (2E-GU-RP) by Luo et al. [40]. the "Hybrid Vehicle-Drone Routing Problem" (HVDRP) by Karak and Abdelghany [41], the "Vehicle Routing Problem with Drones" (VRPD) by Wang and Sheu [42], the "k-Multi-visit Drone Routing Problem" (k-MVDRP) by Poikonen and Golden [43, 44], and lastly the "Two Echelon Vehicle Routing Problem with Drones" (2EVRPD) by Kitjacharoenchai et al. [45].

In the recent VRPD research, Zhu [46] investigated collaborative multi-truck–multi-drone delivery based on local takeoff and landing modes. Trucks were not involved in the problem of distribution by drones (DDP) and the carrier problem of drones (CVP-D). Salama and Srinivas [47] first relaxed the common assumption of restricting drone operations to customer locations by allowing the truck to stop at non-customer locations (referred to as flexible sites for drone) LRO.

## Chapter 3

## Research Methodology

#### 3.1 Problem Definition

In general, the humanitarian supplies delivery problem focuses on making relief goods distribution operations such that supplies can be efficiently and quickly transported from distributing points to affected areas. The delivery problem is considered a critical operation in the Response phase as part of the Disaster Management Cycle diagram, as shown in Figure 3.1, which aims to save lives and minimize the immediate impacts of the disasters. Many studies have examined this problem by treating it as a vehicle routing problem with different objectives. Time is the most common objective in disaster relief, including the sum of travel times, the total delay cost, and the total response time.

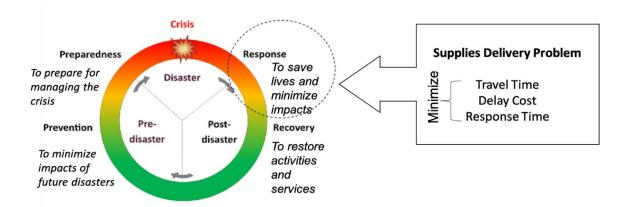


Figure 3.1: Supplies Delivery Problem as part of the Response Phase in the Disaster Management Cycle diagram

The I-VRPD is a combinatorial optimization problem that can be formulated by Mixed Integer Programming (MIP). The problem can be defined on a directed graph G=(V,E) in which V represents a set of n destination nodes with one depot and E represents the set of arcs in the graph. The new integrated system provides flexibility and options for clients to receive items from any vehicle fleet in which each type of fleet has its advantage. For example, while a traditional truck delivers packages with large volumes or loads to natural disaster victims who might be

located far from the depot, the hybrid truck with small drones can deliver items with small volumes or light loads to the victims who are located close to the depot. In addition, a large drone can carry multiple heavy items with more extended battery capacity than small drones, ideally an excellent fit for the disaster period, which requires faster delivery for large items. The benefits of this configuration could potentially reduce operational costs, improve overall delivery speed, and reduce the waiting times of the victims in the affected zones.

It is important to note that each vehicle fleet is operated independently, and all vehicle units are assumed to be homogenous. Each hybrid truck can only carry a limited amount of small drones. A small drone has single unit capacity while a large drone has its own certain capacity. Both hybrid truck and traditional truck have the same capacity and unlimited endurance. All small drones in the fleet have the same battery capacity and so do the large drones. The battery capacity will determine how long it can fly before receiving a service. We assume that small drones can only land at the destination locations (nodes) on the graph. This assumption applies to all other vehicle fleets as well. In addition, a small drone and a hybrid truck must wait for each other if one happens to arrive at the node first. Finally, whenever a small drone is launched from a hybrid truck, it must return to the same hybrid truck after finishing the delivery.

#### 3.2 Notation

Three vehicle fleet types are defined as a set of  $K = \{1, 2, 3, ..., k\}$ ,  $VT = \{1,2,3,...,vt\}$  and  $VD = \{1,2,3,...,vd\}$ , which represent a hybrid truck fleet, a traditional truck fleet, and a large drone fleet accordingly. They must carry a load less than their capacities (Q for a hybrid truck, QVT for a traditional truck, and QVD for a large drone). Each fleet type consists of a certain number of homogeneous vehicle units. Each unit of a hybrid truck is attached with a set of small drones,  $KD = \{1, 2, 3, ..., kd\}$ , each can handle a load up to QD. The amount of load is measured by weight unit for all vehicles. In addition, the drone's travel capability is restricted by its battery limitation, defined as B for a small drone and BVD for a large drone. Let  $D_i$  be a demand for each destination node i from 1,2,3,...,n.

Let  $au_{i,j}^T$  be a truck travel time between node i and node j and similarly let  $au_{i,j}^D$  be a drone travel time between node i and node j. The I-VRPD is said to be symmetric if  $au_{i,j}^T =$ 

 $au_{j,i}^T$  and  $au_{i,j}^D = au_{j,i}^D$  and asymmetric otherwise. Based on the triangle inequality, the travel time for both truck and drone must satisfy  $au_{i,k}^T + au_{k,j}^T \ge au_{i,j}^T$ ,  $au_{i,k}^D + au_{k,j}^D \ge au_{i,j}^D$ .

For readability purposes, we define the set of destination nodes  $C = \{1, 2, 3, ..., n\}$  and a set  $C_0 = \{0(s), 1, 2, 3, ..., n\}$  as the set of destination nodes plus a starting depot, and set  $C_+ = \{1, 2, 3, ..., 0(r)\}$  as the set of destination nodes plus the returning depot. We define the following decision variables: Let  $x_{i,j}^k = 1$  if a hybrid truck k travels from a node i to a node j and 0 otherwise. Similarly, let  $xvt_{i,j}^{vt}$  and  $xvd_{i,j}^{vd} = 1$  if a traditional truck k and a large drone k0 each from a node k1 to a node k3 node k4 to a node k5 node k6 hybrid truck k6 travels from a node k7 node k8 node k9 and k9 node k9 and k9 otherwise. Additionally, we use variables k9 node k9 node

To track operational time, we denote the variable  $tt_j^k$  as the arrival time of the hybrid truck k and  $dt_j^{kd,k}$  as the arrival time of the small drone kd of the hybrid truck k at node j.  $tt_j^k$  and  $dt_j^{kd,k}$  are are adjusted to be the same in any node j. The variables  $tvt_j^{vt}$  and  $tvt_j^{vd}$  represent the traditional truck vt and large drone arrival time at node  $j \in \mathcal{C}_+$  accordingly. Lastly, we define the variables  $u_i^k$   $u_i^{vt}$ ,  $u_i^{vd}$  for the VRP sub-tour elimination constraints and the variable  $la_i^{kd,k}$  for the launching and landing status of a small drone.

The notations can be summarized as follows:

Set

- $C = \{1, 2, 3, 4, 5, 6, ..., n\}$  represents the set of all customers
- ullet  $C_0=ig\{0(s),\ 1,\ 2,\ 3,\ 4,\ 5,...,nig\}$  represents the set of all customers including the depot
- ullet  $C_+ = \{1, 2, 3, 4, 5, ..., n, 0(r)\}$  represents the set of all customers including the depot
- ullet  $N=\mathcal{C}\cup\mathcal{C}_0\cup\mathcal{C}_+$  represents all the nodes in the entire operation
- $K = \{1,2,3,...,k\}$  represents the set of all units of hybrid-trucks in the operation.
- KD = {1,2,3,...,kd} represents the set of all units of small drones in each truck.
- VT = {1,2,3,...,vt} represents the set of traditional trucks in the operation

• VD = {1,2,3,...,vd} represents the set of large drones in the operation

#### **Parameters**

- $\tau_{i,j}^T = Duration \ of \ time \ for \ a \ truck \ to \ travel \ from \ node \ i \ to \ node \ j$
- $\tau_{i,i}^{D} = Duration of time for a drone to travel from node i to node j$
- Q = Hybrid-trucks capacity (Same for all hybrid-trucks)
- Qd = Small drone capacity (Same for all small drones)
- $Qvt = Traditional\ truck\ capacity\ (Same\ for\ all\ tradtional\ trucks)$
- Qvd = Large drone capacity (Same for all large drones)
- $B = Battery \ limit for small drones (Small drone's battery \ life)$
- BVD = Battery limit for large drones (Large drone's battery life)
- $D_i = Customer\ demand\ at\ each\ node\ i$

#### Main Variables

- $x_{i,j}^k = \{0,1\}$  indicates whether a hybrid truck k travels from node i to node j or not
- $xvt_{i,i}^{vt} =$ 
  - {0,1} indicates whether a traditional truck vt travels from node i to node j or not
- $xvd_{i,i}^{vd} =$ 
  - $\{0,1\}$  indicates whether a large drone vd travels from node i to node j or not
- $y_{i,j,p}^{kd,k} =$ 
  - $\{0,1\}$  indicates whether a drone kd of truck k travels from node i to node j and return to node p or not
- $Tt_i^k = The time that a hybrid truck k arrives at node i$
- $Dt_i^{kd,k} = The time that a small drone kd of truck k arrives at node i$
- $Tvt_i^{vt} = The \ time \ that \ a \ traditional \ truck \ vt \ arrives \ at \ node \ i$
- $Tvd_i^{vd} = The \ time \ that \ a \ large \ drone \ vd \ arrives \ at \ node \ i$
- $u_i^k, u_i^{vt}, u_i^{vd} = Auxiliary \ variables \ for \ subtour \ elimination$
- $la_i^{kd,k} = \{0,1\}$  indicates the state of node i which can launch a drone (0 means launchable state, 1 means unlaunchable state)
- $Bc_i^{vd} = The \ amount \ of \ battery \ consumption \ at \ node \ i \ of \ a \ large \ drone \ vd$

#### 3.3 The key part of the model

The optimization is separated into three parts: 1.) Decision variables, 2.) Objective function, and 3.) Sets of constraints. All variables used in this model are defined and described in Section 2.2.1 in detail. As for the objective function, we want to minimize the total delivery time of all vehicle fleets, so the objective function's components include the delivery time of the traditional truck fleet, the delivery time of the hybrid truck fleet, and the delivery time of the large drone

fleet. As the total delivery time decreases, it will benefit natural disaster victims. They would be able to receive the supply kits such as food, water, and medicine at a faster speed which is part of the immediate actions to save lives and minimize impacts in the Response Phase of the Disaster Management Cycle diagram. Lastly, there are several sets of constraints that can be divided into different groups as follows:

- The set of constraints ensures that every customer is guaranteed to receive a package.
- Flow conservation and continuity for all trucks/large drones.
- Flow conservation and continuity for small drones in Hybrid trucks.
- Capacity constraints to ensure that each vehicle must be able to carry items within its capacity.
- Battery consumption constraints to make sure that drones must operate within their battery limit.
  - Time adjustment constraints to keep track of the delivery time of all vehicles.

#### 3.4 Mathematical Formulation

We present the MIP formulation for I-VRPD as follows:

**Objective** 

minimize 
$$\sum_{k \in K} tt_{0(r)}^k + \sum_{vt \in VT} tvt_{0(r)}^{vt} + \sum_{vd \in VD} tvd_{0(r)}^{vd}$$
 (1)

The objective function (1) minimizes the total arrival time of all vehicle units across different fleets at the depot.

Subject to

$$\sum_{k \in K} \sum_{kd \in KD} y d_i^{kd,k} + \sum_{k \in K} y t_i^k + \sum_{vt \in VT} y v t_i^{vt} + \sum_{vd \in VD} y v d_i^{vd} = 1; \ \forall i \in C$$
 (2)

Constraints (2) ensure that each destination is guaranteed to receive the package from one of the following vehicles: a hybrid truck, a small drone, a traditional truck, and a large drone exactly once.

$$\sum_{i \in C_+} x_{0(s),i}^k = 1; \ \forall k \in K$$
 (3)

$$\sum_{i \in C_0} x_{i,0(r)}^k = 1; \ \forall k \in K$$

$$\sum_{i \in C_+} x_{i,i}^k = \sum_{i \in C_0} x_{i,i}^k = y t_i^k; \ \forall i \in C, \ \forall k \in K$$
 (5)

Constraints (3), (4), and (5) maintain the flow conservation of the hybrid truck at the depot, (3)&(4), and each destination node i (5) by enforcing that the hybrid truck k must leave the node whenever it enters the node.

$$\sum_{i \in C_+} xvt_{0(s),i}^{vt} = 1; \ \forall vt \in VT \tag{6}$$

$$\sum_{i \in C_0} xvt_{i,0(r)}^{vt} = 1; \ \forall vt \in VT \tag{7}$$

$$\sum_{j \in C_+} xvt_{i,j}^{vt} = \sum_{j \in C_0} xvt_{j,i}^{vt} = yvt_i^{vt}; \ \forall i \in C, \ \ \forall vt \in VT$$

$$\tag{8}$$

$$\sum_{i \in C_+} xvd_{0(s),i}^{vd} = 1; \ \forall vd \in VD \tag{9}$$

$$\sum_{i \in C_0} xvd_{i,0(r)}^{vd} = 1; \ \forall vd \in VD$$
 (10)

$$\sum_{j \in C_+} xvd_{i,j}^{vd} = \sum_{j \in C_0} xvd_{j,i}^{vd} = yvd_i^{vd}; \ \forall i \in C, \forall vd \in VD$$
 (11)

Similarly, the sets of constraints (6) to (8) and (9) to (11) impose the same restriction for a traditional truck and a large drone which ensures the flow conservation and guarantees the departure and arrival to the depot.

$$\sum_{i \in C} \sum_{p \in C} y_{i,j,p}^{kd,k} = y d_j^{kd,k}; \ \forall j \in C, \forall k \in K, \forall kd \in KD$$
 (12)

Constraints (12) ensure that whenever a small drone travels from node i to node j and from node j to node p, it will reach a destination at node j.

$$\sum_{kd\in KD} \sum_{k\in K} \sum_{i\in C} \sum_{p\in C} y_{i,i,p}^{kd,k} \le 1; \ \forall i\in C$$
 (13)

$$\sum_{kd\in KD} \sum_{k\in K} \sum_{p\in C} \sum_{j\in C} y_{p,j,i}^{kd,k} \le 1; \ \forall i\in C$$

$$\tag{14}$$

Constraints (13) and (14) enforce that, at most, one small drone must depart from and arrive at a hybrid truck at each stop.

$$2y_{i,j,p}^{kd,k} \le \sum_{\substack{h \in C_0 \\ h \neq i}} x_{h,i}^k + \sum_{\substack{l \in C \\ l \neq p}} x_{l,p}^k; \forall i, j, p \in C, \forall k \in K, \forall kd \in KD$$

$$\tag{15}$$

Constraints (15) state that if a small drone departs from node i, delivers a package at node j, and lands at node p, then it is guaranteed that a hybrid truck would stop by at node i and node p.

$$\sum_{kd\in KD} \sum_{k\in K} \sum_{i\in C} \sum_{p\in C} y_{i,j,p}^{kd,k} \leq 1 - \sum_{kd\in KD} \sum_{k\in K} \sum_{a\in C} \sum_{b\in C} y_{j,a,b}^{kd,k} ; \forall j \in C$$

$$(16)$$

$$\sum_{kd\in KD} \sum_{k\in K} \sum_{i\in C} \sum_{p\in C} y_{i,j,p}^{kd,k} \leq 1 - \sum_{kd\in KD} \sum_{k\in K} \sum_{a\in C} \sum_{b\in C} y_{a,b,j}^{kd,k} ; \forall j\in C$$

$$(17)$$

Constraints (16) and (17) ensure that no flow enters or leaves node j when a small drone make a delivery at node j accordingly. The sets of constraints (18) to (25) consider the correctness of a small drone's launching and landing operation. They track whether a particular drone has already been launched and ensure that it can never be relaunched before returning to the truck.

$$la_i^{kd,k} \left( \sum_{j \in C} \sum_{p \in C} y_{p,j,i}^{kd,k} \right) = 0; \forall i \in N, \forall k \in K, \forall kd \in KD$$
(18)

$$la_i^{kd,k} \left( \sum_{j \in C} \sum_{p \in C} y_{i,j,p}^{kd,k} \right) = 0; \forall i \in N, \forall k \in K, \forall kd \in KD$$
(19)

Constraints (18) and (19) enforce that when  $la_i^{kd,k}=1$ , a small drone can not enter or leave node i and vice versa.

$$la_{j}^{kd,k} \geq 1 - M(2 - x_{i,j}^{k} - \sum_{q \in C} \sum_{p \in C} y_{i,q,p}^{kd,k} + la_{i}^{kd,k} + \sum_{a \in C} \sum_{b \in C} y_{a,b,j}^{kd,k}); \forall i, \forall j \in C, \ \forall k \in K, \forall kd \in KD \quad (20)$$

$$\begin{aligned} la_{j}^{kd,k} &\leq 1 + M(2 - x_{i,j}^{k} - \sum_{q \in C} \sum_{p \in C} y_{i,q,p}^{kd,k} + la_{i}^{kd,k} + \sum_{a \in C} \sum_{b \in C} y_{a,b,j}^{kd,k}); \forall i, \forall j \in C, \ \forall k \in K, \forall kd \in KD \end{aligned}$$

Constraints (20) and (21) state that as a truck travels from node i to node j, if a small drone is launched from node i and has not returned to node j then  $la_j^{kd,k}$  must equal 1.

$$la_{j}^{kd,k} \ge 1 - M(2 - x_{i,j}^{k} - la_{i}^{kd,k} + \sum_{a \in C} \sum_{b \in C} y_{a,b,j}^{kd,k}); \forall i, \forall j \in C, \ \forall k \in K, \forall kd \in KD$$
 (22)

$$la_{j}^{kd,k} \leq 1 + M(2 - x_{i,j}^{k} - la_{i}^{kd,k} + \sum_{a \in C} \sum_{b \in C} y_{a,b,j}^{kd,k}); \forall i, \forall j \in C, \ \forall k \in K, \forall kd \in KD$$
(23)

Similarly, constraints (22) and (23) state the situation where a small drone was previously launched ( $la_i^{kd,k}=1$ ) and has not arrived at node j where the hybrid truck is scheduled to visit. If this is the case, then  $la_i^{kd,k}$  must equal to 1.

$$la_j^{kd,k} \ge -M(2 - x_{i,j}^k - \sum_{a \in C} \sum_{b \in C} y_{a,b,j}^{kd,k}); \ \forall i, \forall j \in C, \ \forall k \in K, \forall kd \in KD$$

$$la_j^{kd,k} \le +M(2-x_{i,j}^k - \sum_{a \in C} \sum_{b \in C} y_{a,b,j}^{kd,k}); \ \forall i, \forall j \in C, \ \forall k \in K, \forall kd \in KD$$

Constraints (24) to (25) state that if a small drone returns to node j where a hybrid truck k is scheduled to visit, then  $la_j^{kd,k}$  must equal 0.

$$D_{j} \leq Qd + M(1 - \sum_{i \in C} \sum_{p \in C} y_{i,j,p}^{kd,k}); \ \forall j \in C, \ \forall k \in K, \forall kd \in KD$$
 (26)

Constraints (26) ensure that a small drone must always carry a load less than its capacity (QD).

$$\sum_{i \in C} D_i \left( y t_i^k \right) + \sum_{i \in C} \sum_{kd \in KD} D_i \left( y d_i^{kd,k} \right) \le Q; \forall k \in K$$
(27)

Constraints (27) restrict that a hybrid truck must always carry the combined loads of both hybrid truck and small drone less than its capacity in any given time.

$$\sum_{i \in C} D_i \left( yvt_i^{vt} \right) \le QVT; \forall vt \in VT \tag{28}$$

$$\sum_{i \in C} D_i \left( yvd_i^{vd} \right) \le QVD; \forall vd \in VD \tag{29}$$

Constraints (28) and (29) address a similar condition as in (27) by ensuring that each traditional truck *vt* must carry the load less and its capacity, and so does the large drone.

The sets of constraints (30) – (32) deal with the battery consumption of drones.

$$\tau_{i,j}^D + \tau_{j,p}^D \le B + M \left( 1 - \sum_{i \in \mathcal{C}} \sum_{p \in \mathcal{C}} y_{i,j,p}^{kd,k} \right); \ \forall j \in \mathcal{C}, \forall k \in \mathcal{K}, \forall kd \in \mathcal{K}$$

$$\tag{30}$$

Constraints (30) address that when a small drone departs from node i, visit node j and return to node p, it must have enough battery to cover the entire flight which must be less its battery capacity B.

$$bc_j^{vd} \ge bc_i^{vd} + \tau_{i,j}^D - M(1 - xvd_{i,j}^{vd}); \ \forall i \in C_0, \forall j \in C_+, \forall vd \in VD$$

$$bc_i^{vd} \le BVD$$

$$(32)$$

Similarly, constraints (31) and (32) ensure that the large drone must have enough battery at any point by limiting the battery consumption to less than the battery capacity.

$$\sum_{j \in \mathcal{C}} y_{i,j}^{kd,k} \left( t t_i^k - d t_i^{kd,k} \right) = 0; \ \forall i \in \mathcal{C}_0, \forall k \in K, \forall kd \in KD$$
 (33)

$$\sum_{j \in \mathcal{C}} y_{j,i}^{kd,k} \left( t t_i^k - d t_i^{kd,k} \right) = 0; \ \forall i \in \mathcal{C}, \forall k \in \mathcal{K}, \forall kd \in \mathcal{K} D$$
 (34)

At node *i*, where both vehicles merge, constraints (33) enforce the departure time of both small drone and hybrid truck to be the same, while constraints (34) enforce the arrival time to be the same for both vehicles.

$$tt_j^k \ge tt_i^k + \tau_{i,j}^T - M(1 - x_{i,j}^k); \ \forall i \in C_0, \forall j \in C_+, \forall k \in K$$
 (35)

$$tvt_{j}^{vt} \ge tvt_{i}^{vt} + \tau_{i,j}^{T} - M(1 - xvt_{i,j}^{vt}); \ \forall i \in C_{0}, \forall j \in C_{+}, \forall vt \in VT$$
 (36)

$$dt_p^{kd,k} \ge dt_i^{kd,k} + \tau_{i,j}^D + \tau_{j,p}^D - M(1 - y_{i,j,p}^{kd,k}); \forall i, \forall j, \forall p \in C, \forall k \in K, \forall kd \in KD$$

$$\tag{37}$$

$$tvd_i^{vd} \ge tvd_i^{vd} + \tau_{i,j}^D - M(1 - xvd_{i,j}^{vd}); \ \forall i \in C_0, \forall j \in C_+, \forall vd \in VD$$

$$\tag{38}$$

Constraints (35), (36), (37), and (38) update the arrival time of the hybrid truck, traditional truck, small drone, and large drone accordingly whenever the vehicles travel from one node to another node.

$$u_{i}^{k} - u_{j}^{k} + Q(x_{i,j}^{k}) \leq \bigcirc -D_{j}; \ \forall i, \ \forall j \in C \cup C_{0} \cup C_{+}, \forall k \in K$$
 (39)
$$D_{i} \leq u_{i}^{k} \leq \bigcirc; \ \forall i, \ \forall j \in C \cup C_{0} \cup C_{+}, \forall k \in K$$
 (40)
$$u_{i}^{vt} - u_{j}^{vt} + Qvt(xvt_{i,j}^{vt}) \leq \bigcirc \lor t - D_{j}; \ \forall i \in N, \forall j \in C$$
  $N, \forall vt \in VT$ 

$$D_i \le u_i^{vt} \le Qvt$$
;  $\forall i \in N, \forall j \in N, \forall vt \in V$  (42)

(41)

$$u_i^{vd} - u_j^{vd} + Qvd(xvd_{i,j}^{vd}) \le Qvd - D_j; \ \forall i \in N, \forall j \in N, \forall j \in N, \forall i \in N, \forall j \in N$$

$$D_i \le u_i^{vd} \le Qvd$$
;  $\forall i \in N, \forall j \in N, \forall vd \in VD$  (44)

Pairs of constraints (39)-(40), (41)-(42), and (43)-(44) ensure that there is no sub-tour in all tours of the hybrid truck fleet, traditional truck fleet, and large drone fleet accordingly [48].

$$x_{i,j}^k, \ y_{i,j,p}^{kd,k}, xvt_{i,j}^{vt}, xvd_{i,j}^{vd}, yt_i^k, yd_i^{kd,k}, yvt_i^{vt}, yvd_i^{vd}, la_i^{kd,k} \in \{0,1\},$$

$$tt_{j}^{k}, dt_{j}^{kd,k}, bc_{i}^{vd}, tvt_{j}^{vt}, tvd_{j}^{vd} \geq 0, \forall i, \forall j, \forall p \in C, \forall k \in K, \forall kd \in KD,, \forall vt \in VT, \forall vd \in VD \ \ (45)$$

Lastly, we specify the types and ranges of the variables in constraints (45). The M value must be large enough, and we can use the delivery time of the traditional trucks by solving the CVRP.

Since the I-VRPD is considered a generalization of the classical VRP, which is proven to be an NP-hard problem, the I-VRPD is, by nature, an NP-hard problem. Therefore, to test the proposed model's performance as part of the strategic operation in disaster response, we have designed a different set of experiments to verify the model and correspondingly compare its solution with different routing models from the previous studies.

## Chapter 4

#### Results

In this section, we ran different experiments to find out the solution of the I-VRPD on various sets of instances. Beginning with a case study conducted in Lafayette Indiana, we want to get the visualization of the solution routes when integrating different fleet types of vehicle together. This experiment would give us a much clearer picture of how this work can benefit the last-mile delivery service in the real-world setting. In the second and third experiments, we solved the small-size benchmark problems with the MIP formation from Section 3 and observe the delivery time among different sets of vehicle fleets. We additionally compare the results of the I-VRPD with other results of the relevant routing models from the literature. These experiments demonstrate the potential gain from implementing the combined fleets vs. a single fleet type. For all experiments, we assume  $\tau_{j,i}^T = 1.5 \tau_{i,j}^D$  based on Brar et al. [49]. Other assumptions still hold valid from Sections 2-1. All experiments were conducted, and the MIP formulation was solved by CPLEX on GAMS 23.51.

#### 4.1 Case Study

In this section, we conduct a case study using the real In this section, we conduct a case study using a real-world scenario to investigate the usefulness of the I-VRPD model in the practical aspect and compare different solution routes under various settings. First, we randomly select eight destination nodes and one depot node in Lafayette/West Lafayette area. For this particular experiment, all trucks are assumed to travel in the road network while the drones travel in the air space in Euclidean space. Other assumptions are still the same as we indicated earlier in the paper. Finally, we ran the MIP from Section 3 in the solver and generated different solution routes, as shown in Figure 4.1.

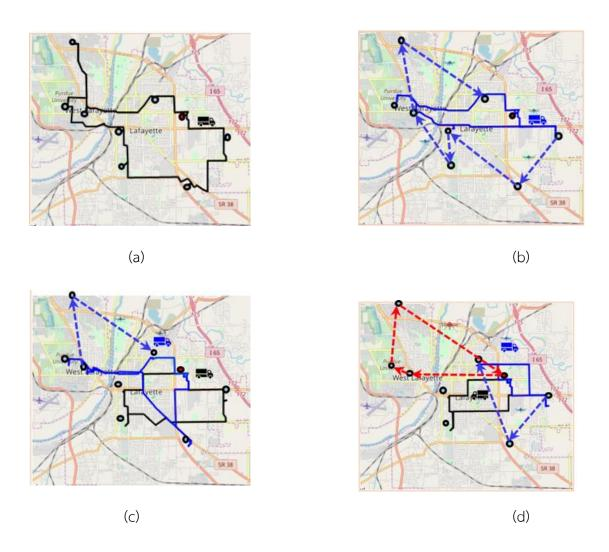


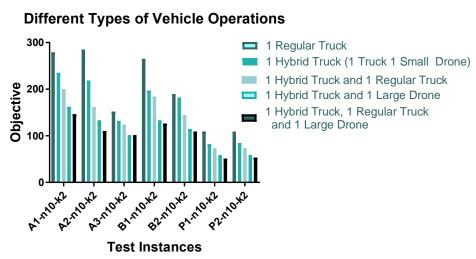
Figure 4.1:Result of the case study. (a) Single Traditional truck (Delivery time: 2046 S.). (b) Single Hybrid truck (Delivery time: 1369 S.). (c) One Hybrid truck & One Traditional truck (Delivery time: 1070 S.). (d) One Hybrid truck, One Traditional truck & One Large (Delivery time: 671 S.).

Figure 4.1(a) represents the solution route using a traditional truck alone which is the typical way of delivery, and Figure 4.1(b) represents the solution route using a hybrid truck with one small drone. The gain from using a drone in the model accounts for a 33% improvement in delivery time. If one traditional truck is added to the operation, as shown in Figure 4.1(c), it will

reduce the delivery time by 21.8%. Lastly, combining a large drone, a hybrid truck, and a traditional truck in operation (Figure 4.1(d)) shows a significant reduction in delivery time by 67% from the traditional truck alone. The case study demonstrates the potential benefit of integrating different types of vehicles in last-mile delivery and illustrates the feasible solution route from the real-world scenario.

#### 4.2 Experiment with VRP Benchmark

In this experiment, we tested our proposed I-VRPD model with the modified CVRP benchmark instances from Augerat et al. (1995) [50, 51]. We used samples of the classical A, B, and P CVRP sets from Augerat et al. (1995). The complete sets have 27, 23, and 23 instances, accordingly, ranging from 31 to 100 customers. The problem sizes and demand distributions are similar, but the customers in sets A, and P are uniformly distributed and in B clustered. For each instance, we ran the model by adjusting the type and the number of vehicles starting from a traditional truck to a whole combination of a hybrid truck, a traditional truck, and a large drone. For simplicity, we assume that all vehicles travel in Euclidean space. All experiment runs use the same set of settings and assumptions, as stated in Section 3. Finally, we set the objective as the makespan of delivery time and showed the results of the experiment in Figure 4.2 and Figure 4.3.



**Figure 4.2**:Result of testing the model with the benchmark using different combinations of vehicles

The results suggest combining different vehicle types can significantly reduce the total delivery time in all tested instances. It can be seen from the chart that using the regular truck or traditional truck returns the longest delivery time among different types of vehicle operations. On the contrary, combining all types of vehicles to make delivery returns the shortest delivery time suitably works best when time is the most critical factor, like during the disaster relief period. Looking at the line graph in Figure 4.3, we can see that the slope is steep at the beginning and begins to stay flat as more resources are added to the operation. This finding shows that adding a hybrid truck equipped with a drone can make a substantial impact while adding a large drone might be less effective in this small-size problem. One explanation is that only a few customers are located on the map and can be served simply with one or two vehicles. Thus, adding a large vehicle may not improve solution performance significantly.

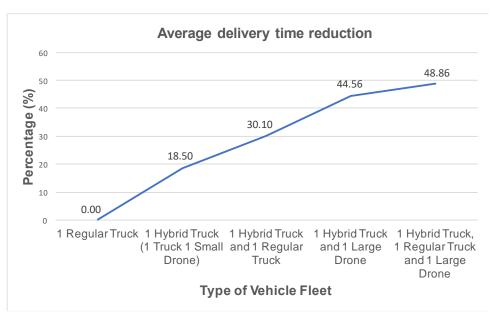


Figure 4.3: Average delivery time reduction among various settings

#### 4.3 Comparison of I-VRPD MIP and other MIP routing models

This section compares the solution between the proposed I-VRPD and other routing models, including VRPD, which utilizes small drones in a hybrid truck, and CVRP on different small-size benchmark instances. We obtained the exact solutions for both I-VRPD and CVRP using the CPLEX. This experiment aims to evaluate the cost (time) saving when combining different fleets of vehicles to make delivery. We also want to get an estimation of how long the solver would

take to return an optimal solution for I-VRPD. For each instance, we set the number of destination nodes to eight and the maximum number of vehicles to two. The CVRP model consists of only traditional trucks, while the VRPD model consists of the only hybrid truck in which each unit is equipped with one small drone [52]. Exactly one hybrid truck with a small drone and one large drone are used in the I-VRPD. The results are shown in Table 4.1.

**Table 4.1.** Comparison of the results between MIP I-VRPD, MIP VRPD and MIP CVRP on small-size instance

			MIP CPL	EX			Improvement (%)	
Instance	I-VRPD		VRPD		CVRP			
instance	Objective	Runtime (Second)	Objective	Runtime (Second)	Objective	Runtime (Second)	I-VRPD v.s. VRPD	I-VRPD v.s
A1-n8-k2	253	623.13	300	2196.09	338	88.72	15.67	25.15
A2-n8-k2	218	455.85	248	2788.66	305	75.30	12.10	28.52
A3-n8-k2	159	382.53	185	1471.09	204	95.86	14.05	22.06
B1-n8-k2	259	653.64	287	2231.58	340	76.11	9.76	23.82
B2-n8-k2	201	609.42	248	1964.14	252	64.66	18.95	20.24
P1-n8-k2	108	256.87	120	1038.87	140	40.86	10.00	22.86
P2-n8-k2	113	177.37	126	1325.49	148	36.83	10.32	23.65
Ave	rage	451.26		1859.41		68.33	12.98	23.76

When comparing I-VRPD to VRPD in column "I-VRPD v.s. VRPD," the results show an improvement in objective value approximately by 12.98% (9.76% (min) to 18.95% (max)) depending on the instance. The objective improvement is much more significant when compared to CVRP in the column "I-VRPD v.s. CVRP," with an average improvement of 23.76% (20.24% (min) to 28.52% (max)). The results from this experiment demonstrate the gain from implementing the new routing model when using all heterogeneous fleet vehicles in the setting. In addition, the MIP takes significant time to generate the optimal solutions even for the small-size problem

(451.26 seconds for I-VRPD, 1859.41 for VRPD, and 68.33 for CVRP). Numerical analysis shows that substantial savings in delivery completion time (13% on average in v.s. VRPD case and 25% on average instances in v.s. CVRP case) can be achieved by using a large drone together with a hybrid truck-drone vehicle for all instances. Our findings also led to several practical insights into using combinations of different types of delivery vehicles.

Based on the experiments, the small-size instances can be optimally solved by the MIP formulation run on CPLEX shown in Section 4.1. Then, we present different routing scenarios in the case study to visually demonstrate the implementation of the I-VRPD in the real-world aspect. Section 4.2 tests our proposed MIP model with some well-known VRP benchmark instances and compares the delivery time using different vehicle type combinations. The result shows that the scenario combining three different delivery vehicles returns the shortest delivery time. Lastly, we compare the I-VRPD and other routing models using the same amount of resources in Section 4.3, which shows significant savings in delivery time.

### Chapter 5

## Summary and Suggestions

#### 5.1 Summary

In this study, we present a new routing model, the Integrated Vehicle Routing Problems with Drones (I-VRPD), combining three routing operations: Traditional truck routing, Hybrid truck routing, and Large drone routing for humanitarian relief delivery. The I-VRPD is considered an extension of the traditional VRP with heterogeneous trucks and drones in which the hybrid truck is equipped with small drones. The study results have shown the benefit of integrating different vehicle fleet types as the delivery time can be reduced significantly, which is quite an essential part of the response phase in disaster management.

#### 5.2 Suggestions

The limitations of this work include 1.) the restriction of a drone with just a payload limit of one parcel per sortie and 2.) the longer computational time of the proposed model as the number of destination nodes as well as the number of delivery vehicles increase. The latter problem can be resolved by developing an efficient heuristic polynomial time algorithm. For future work, we can consider different fleets of vehicles or various modes of operation, including electric bikes, scooters, and droids. We can also reformulate the MIP formulation to strengthen the computational performance of the mathematical models using valid inequalities. From an algorithmic perspective, designing other metaheuristic algorithms could effectively solve the I-VRPD problem with a better objective value and lower computational time.

## Chapter 6

## Output

This research under the paper named "Integration of three vehicle fleet types for delivering relief supplies during a natural disaster" was accepted to be published in Applied Science and Engineering Progress (ASEP) (E-ISSN: 2673-0421), Volume 17, 2023.

#### References

- [1] T. Laseter, A. Tipping, and F. Duiven, "The Rise of the Last-Mile Exchange," 2018. [Online]. Available: https://www.strategy-business.com/article/The-Rise-of-the-Last-Mile-Exchange [2] A. Otto, N, Agatz, J. Campbell, B. Golden, and E. Pesch, "Optimization approaches for civil applications of unmanned aerial vehicles (UAVs) or aerial drones: A survey," *Networks*, vol. 72, no. 4, pp. 411-458, 2018.
- [3] S. Herrera, "The Drones Are Coming! How Amazon, Alphabet and Uber Are Taking to the Skies," 2019. [Online]. Available: <a href="https://www.wsj.com/articles/the-drones-are-coming-11571995806">https://www.wsj.com/articles/the-drones-are-coming-11571995806</a>.
- [4] A. Hern, "DHL launches first commercial drone 'parcelcopter' delivery service," 2014. [Online]. Available: https://www.theguardian.com/technology/2014/sep/25/german-dhl-launches-first commercial-drone-delivery-service
- [5] C. C. Murray, and A. G. Chu, "The flying sidekick traveling salesman problem: Optimization of drone-assisted parcel delivery," *Transportation Research Part C: Emerging Technologies*, vol. 54, pp. 86–109, 2015.
- [6] A. J. Hawkins, "Elroy Air's massive cargo drone completes its first test flight," 2019. [Online]. Available: <a href="https://www.theverge.com/2019/8/28/20812547/elroy-air-cargo-drone-delivery-test-flight-camp-roberts-san-francisco">https://www.theverge.com/2019/8/28/20812547/elroy-air-cargo-drone-delivery-test-flight-camp-roberts-san-francisco</a>
- [7] F. Shivakumar, "Giant cargo drones will deliver packages farther and faster," 2019. [Online]. Available: <a href="https://www.theverge.com/2019/6/10/18657150/autonomous-cargo-drones-delivery-boeing-aircraft-faa-regulation">https://www.theverge.com/2019/6/10/18657150/autonomous-cargo-drones-delivery-boeing-aircraft-faa-regulation</a>
- [8] N. Boysen, , S. Fedtke, and S. Schwerdfeger, "Last-mile delivery concepts: a survey from an operational research perspective," *OR Spectrum*, 1-58, 2020.
- [9] G. Macrina, L. D. P. Pugliese, F. Guerriero, and G. Laporte, "Drone-aided routing: A literature review," *Transportation Research Part C: Emerging Technologies*, 120, 2020.
- [10] D. Rojas Viloria, E. L. Solano-Charris, A. Muñoz-Villamizar, and J. R. Montoya-Torres, "Unmanned aerial vehicles/drones in vehicle routing problems: a literature review," *International Transactions in Operational Research*, 2020.

- [11] J. F. Cordeau, G. Laporte, M. W. Savelsbergh, and D. Vigo, "Chapter 6 Vehicle Routing," *Transportation Handbooks in Operations Research and Management Science*, pp. 367–428, 2007, DOI: 10.1016/s0927-0507(06)14006-2
- [12] B. Golden, S. Raghavan, and, E. Wasil, "The Vehicle Routing Problem: Latest Advances and New Challenges," *Operations Research/Computer Science Interfaces*, vol. 43, 2008.
- [13] J. Krarup, "Vehicle routing: Methods and studies," *European Journal of Operational Research*, vol. 38, no. 1, pp. 126–127, 1989.
- [14] P. Toth, and D. Vigo, "Vehicle routing: problems, methods, and applications," in *Society for Industrial and Applied Mathematics*, 2014.
- [15] A. Ponza, "Optimization of Drone-Assisted Parcel Delivery," 2015. [Online]. Available: http://tesi.cab.unipd.it/51947/1/Andrea\_Ponza\_Analisi\_e\_ottimizzazione\_nell%27uso\_di\_droni\_per\_la\_consegna\_di\_prodotti.pdf
- [16] Q. M. Ha, Y. Deville, Q. D. Pham, and M. H. Hà, "On the min-cost Traveling Salesman Problem with Drone," *Transportation Research Part C: Emerging Technologies*, vol. 86, pp. 597–621, 2018.
- [17] H. Y. Jeong, B. D. Song, and S. Lee, "Truck-drone hybrid delivery routing: Payload-energy dependency and No-Fly zones," *International Journal of Production Economics*, vol. 214, pp. 220–233, 2019.
- [18] C. C. Murray, and R. Raj, "The multiple flying sidekicks traveling salesman problem: Parcel delivery with multiple drones," *Transportation Research Part C: Emerging Technologies*, vol. 110, pp. 368–398, 2020.
- [19] P. Kitjacharoenchai, M. Ventresca, M. Moshref-Javadi, S. Lee, J. M. Tanchoco, and P. A. Brunese, "Multiple traveling salesman problem with drones: Mathematical model and heuristic approach," *Computers & Industrial Engineering*, vol. 129, pp. 14-30, 2019.
- [20] N. Agatz, P. Bouman, and M. Schmidt, "Optimization Approaches for the Traveling Salesman Problem with Drone," *Transportation Science*, vol. 52, no. 4, pp. 965–981, 2018.
- [21] P. Bouman, N. Agatz, and M. Schmidt, "Dynamic Programming Approaches for the Traveling Salesman Problem with Drone," *Networks*, vol. 72, no. 4, pp. 528-542, 2018.

- [22] E. E. Yurek, and H. C. Ozmutlu, "A decomposition-based iterative optimization algorithm for traveling salesman problem with drone," *Transportation Research Part C: Emerging Technologies*, vol. 91, pp. 249-262, 2018.
- [23] M. Marinelli, L. Caggiani, M. Ottomanelli, and M. Dellorco, "En route truck–drone parcel delivery for optimal vehicle routing strategies," *IET Intelligent Transport Systems*, vol. 12 no. 4, pp. 253-261, 2018.
- [24] N. Mathew, S. L. Smith, and S. L. Waslander, "Planning Paths for Package Delivery in Heterogeneous Multirobot Teams," *IEEE Transactions on Automation Science and Engineering*, vol. 12, no. 4, pp. 1298-1308, 2015.
- [25] P. Tu, N. Dat, and P. Dung, "Traveling salesman problem with multiple drones," in *Proceedings of the Ninth International Symposium on Information and Communication Technology*, ACM, pp. 46-53, 2018.
- [26] S. Kim, and I. Moon, "Traveling salesman problem with a drone station," *IEEE Transactions on Systems, Man, and Cybernetics: Systems*, vol. 49, no. 1, pp. 42-52, 2019.
- [27] S. M. Ferrandez, T. Harbison, T. Weber, R. Sturges, and R. Rich, "Optimization of a truck-drone in tandem delivery network using k-means and genetic algorithm," *Journal of Industrial Engineering and Management*, vol. 9, no. 2, pp. 374-388, 2016.
- [28] S. Poikonen, and B. Golden, "Multi-visit drone routing problem," *Computers & Operations Research*, vol. 113, 2020.
- [29] X. Wang, S. Poikonen, and B. Golden, "The vehicle routing problem with drones: Several worst-case results," *Optimization Letters*, vol. 11, no. 4, pp. 679-697, 2016.
- [30] J. F. Campbell, D. Sweeney, and J. Zhang, "Strategic design for delivery with trucks and drones," Tech. Rep., Apr. 2017.
- [31] J. G. Carlsson, and S. Song, "Coordinated Logistics with a Truck and a Drone," *Management Science*, vol. 64, no. 9, pp. 4052–4069, 2018.
- [32] I. Hong, M. Kuby, and A. Murray, "A Deviation Flow Refueling Location Model for Continuous Space: A Commercial Drone Delivery System for Urban Areas," *Advances in Geocomputation Advances in Geographic Information Science*, pp. 125-132, 2017.
- [33] D. Schermer, M. Daniel, and O.Wendt, "A Variable Neighborhood Search Algorithm for Solving the Vehicle Routing Problem with Drones," Tech. Rep., 2018.

- [34] K. Dorling, J. Heinrichs, G. G. Messier, and S. Magierowski, "Vehicle Routing Problems for Drone Delivery," *IEEE Transactions on Systems, Man, and Cybernetics: Systems*, vol. 47, no. 1, pp. 70–85, 2017.
- [35] A. M. Ham, "Integrated scheduling of m-truck, m-drone, and m-depot constrained by time-window, drop-pickup, and m-visit using constraint programming," *Transportation Research Part C: Emerging Technologies*, vol. 91, pp 1-14, 2018.
- [36] M. W. Ulmer, and B. W. Thomas, "Same-day delivery with a heterogeneous fleet of drones and vehicles," Tech. Rep., pp. 1-30, 2017.
- [37] C. Cheng, Y. Adulyasak, and L. M. Rousseau, "Formulations and Exact Algorithms for Drone Routing Problem," Working Paper, 2018
- [38] L. D. P. Pugliese, and F. Guerriero, "Last-Mile Deliveries by Using Drones and Classical Vehicles," in *International Conference on Optimization and Decision Science*, pp. 557-565, 2017.
- [39] I. Dayarian, M. Savelsbergh, and J. P. Clarke, "Same-Day Delivery with Drone Resupply," Tech. Rep., 2018 [Online]. Available:
- http://www.optimization-online.org/DB FILE/2017/09/6206. pdf.
- [40] Z. Luo, Z. Liu, and J. Shi, "A two-echelon cooperated routing problem for a ground vehicle and its carried unmanned aerial vehicle," *Sensors*, vol. 17, no. 5, pp. 1144, 2017.
- [41] A. Karak, and K. Abdelghany, "The hybrid vehicle-drone routing problem for pick- up and delivery services," *Transportation Research Part C: Emerging Technologies*, vol. 102, pp. 427-449, 2019.
- [42] Z. Wang, and J. B. Sheu, "Vehicle routing problem with drones," *Transportation research* part B: methodological, vol. 122, pp. 350-364, 2019.
- [43] S. Poikonen, and B. Golden, "Multi-visit drone routing problem," *Computers & Operations Research*, vol. 113, 2020.
- [44] S. Poikonen, X. Wang, and B. Golden, "The vehicle routing problem with drones: Extended models and connections," *Networks*, vol. 70, no. 1, pp. 34-43, 2017.
- [45] P. Kitjacharoenchai, B. C., Min, and S. Lee, "Two echelon vehicle routing problem with drones in last mile delivery," *International Journal of Production Economics*, vol 225, 2020.

- [46] K. Zhu, H. Bin, and Z. Tao. "Multi-UAV Distributed Collaborative Coverage for Target Search Using Heuristic Strategy." *Guidance, Navigation and Control*, vol.1, no. 1, 2021.
- [47] M.R. Salama, and S. Srinivas, "Collaborative truck multi-drone routing and scheduling problem: Package delivery with flexible launch and recovery sites," *Transportation Research Part E:Logistics and Transportation Review*, vol. 164, 2022.
- [48] M. Desrochers, and G. Laporte, "Improvements and extensions to the Miller-Tucker- Zemlin subtour elimination constraints," *Operations Research Letters*, vol. 10, no.1, pp. 27–36, 1991.
- [49] S. Brar, R. Rabbat, V. Raithatha, G. Runcie, and A. Yu, "Drones for Deliveries," 2015. [Online]. Available:http://scet.berkeley.edu/wp-content/uploads/ConnCarProjectReport-1.pdf
- [50] P. Augerat, "VRP Problem Instances," 1995. [Online]. Available: http://vrp.atd-lab.inf.puc-rio.br/index.php/en/
- [51] G. Clarke, and J. R.Wright, "Scheduling of Vehicle Routing Problem from a Central Depot to a Number of Delivery Points," *Operations Research*, vol. 12, pp. 568-581, 1964.
- [52] G. Laporte, "Fifty years of vehicle routing," *Transportation Science*, vol. 43, no. 4, pp. 408-416, 2009. [51] Z. Wang, and J. B. Sheu, "Vehicle routing problem with drones," *Transportation research part B: methodological*, vol. 122, pp. 350-364, 2019.

## รายงานทางการเงิน

## รายละเอียดงบประมาณการวิจัย จำแนกดังนี้

หมวดเงิน	เงินที่ตั้งไว้ (บาท)	ค่าใช้จ่ายจริง (บาท)
<u>งบบุคลากร</u>		
- หัวหน้าโครงการวิจัย (ไม่เกินร้อยละ 10 ของงบประมาณโครงการ)	15,000.00	15,000.00
<ul> <li>ค่าจ้างชั่วคราวเหมาจ่ายรายเดือนผู้ช่วย</li> <li>นักวิจัยระดับปริญญาตรี อัตรา 18,000 x</li> <li>เดือน</li> </ul>	90,000.00	90,000.00
ค่าใช้จ่ายในการดำเนินงาน		
- ค่าใช้จ่ายในการ Run Model	31,800.00	31,800.00
- ค่าใช้จ่ายในการสืบค้นและรวบรวม		
ข้อมูลและศึกษาวิจัย	4,200.00	4,200.00
- ค่ายานพาหนะ	5,000.00	5,000.00
ค่าวัสดุ		
- ค่าตีพิมพ์	4,000.00	4,000.00
รวมทั้งหมด	150,000.00	150,000.00

## ประวัตินักวิจัย

ชื่อและนามสกุล (ภาษาไทย) ดร.พชร กิจจาเจริญชัย

ชื่อและนามสกุล (ภาษาอังกฤษ) Dr.Patchara Kitjacharoenchai

**ตำแหน่งปัจจุบัน** อาจารย์ประจำคณะโลจิสติกส์

หน่วยงานสังกัด คณะโลจิสติกส์ มหาวิทยาลัยบูรพา ต.แสนสุข อ.เมือง จ.ชลบุรี

ไปรษณีย์อิเล็กทรอนิกส์ (e-mail) patchara.ki@buu.ac.th

ประวัติการศึกษา Ph.D. in Industrial Engineering, Purdue University

M.S. in Industrial Engineering, Georgia Institute of

Technology

B.S. in Industrial Engineering, Purdue University

ความเชี่ยวชาญ Optimization/Simulation for logistics and transportation,

Warehouse and material handling management,

Drone for last-mile delivery, Vehicle routing problem

#### ผลงานทางวิชาการ

- 2566 Kitjacharoenchai, P., Sittivijan, S. (2022). Integration of three vehicle fleet types for delivering relief supplies during a natural disaster. *Applied Science and Engineering Progress, 17.*
- 2565 Jaroojit, N., Kitjacharoenchai, P. (2021). Applying of technology to increase the efficiency of inventory management: A case study of product shelf manufacturer. *Sripatum Chonburi Journal*, 19(2), 130-141.
- 2563 Kitjacharoenchai, P., Min, B. C., & Lee, S. (2020). Two echelon vehicle routing problem with drones in last mile delivery. *International Journal of Production Economics*, *225*, 107598.
- 2562 Kitjacharoenchai, P., & Lee, S. (2019). Vehicle Routing Problem with Drones for Last Mile Delivery. *Procedia Manufacturing*, *39*(C), 314-324.
- 2562 Kitjacharoenchai, P., Ventresca, M., Moshref-Javadi, M., Lee, S., Tanchoco, J. M., & Brunese, P. A. (2019). Multiple Traveling Salesman Problem with Drones: Mathematical Model and Heuristic. Approach. *Computers & Industrial Engineering*, 129, 14-30.